

MASON COUNTY ROAD COMMISSION

Michael Ingison, Chairman Jeff Conklin, Vice-Chairman Deb Del Zoppo, Member Steven D. Wessels, Manager/Director Eric Nelson P.E., County Highway Engineer

2024 LAKESHORE DRIVE BOX CULVERT

Addendum #1 - March 19, 2024

	PΙ	ease	see	the	revis	sed:
--	----	------	-----	-----	-------	------

County Highway Engineer

Progress Clause & Proposal (signature page)

Add the below EGLE Permit to the Bid Documents:

EGLE Permit – Lakeshore Drive over South Bayou of Hamlin Lake

Please acknowledge receipt of Addendum #1 and return this to the MCRC prior to bidding or with the bid. Failure to acknowledge Addendum #1 shall be a basis for rejection of the bid.

Company:		
Address:		
Email:		
Business Phone:		
Signature:	Date	
Eric R. Nelson, P.E.		

PROGRESS CLAUSE

The Engineer anticipates that construction can begin no earlier than 10 calendar days after award or as directed by the Engineer.

In no case shall any work be commenced prior to receipt of formal notice of award by the Department.

The Contractor shall prepare and submit a complete, detailed, signed Progress Schedule to the Engineer. The Contractor will have twelve (12) consecutive weeks to complete the project once the road is closed to traffic.

If construction begins in the 2024 calendar year, the open to traffic date is November 8, 2024.

If the construction begins in the 2025 calendar year, the open to traffic date is November 8, 2025.

No work shall take place between November 8th, 2024, to April 7, 2025, unless approved by the Engineer.

The entire project must be completed by the final completion date of November 8, 2025.

Unless specific pay items are provided in the contract, any extra costs incurred by the Contractor due to cold-weather protection and winter grading will not be paid for separately but will be included in the payment of other pay items in the contract.

After award and prior to the start of work, the Contractor must attend a preconstruction meeting with the Engineer. The Engineer will determine the day, time and place for the preconstruction meeting. The meeting will be conducted after the project award and may be rescheduled if there are delays in the award of the project.

The named subcontractor(s) for Designated and/or Specialty Items, as shown in the Proposal, should attend the preconstruction meeting if such items materially affect the work schedule.

Failure by the Contractor to meet interim completion, open to traffic, and/or final completion dates will result in the assessment of liquidated damages in accordance with subsection. 108.10.C.1 and 108.10.C.2 of the Standard Specifications for Construction.

PROPOSAL

2024 Lakeshore Drive Box Culvert

To: Board of Mason County Road Commission 510 East State Street P.O. Box 247 Scottville, Michigan 49454-0247

Gentlemen:

The undersigned Contractor submits the following unit prices for the Lakeshore Drive Box Culvert project in Mason County. All unit prices shall be firm for the 2024 Lakeshore Drive Box Culvert project, MDOT 2020 Standard Specifications shall apply, as modified herein and by the attached special provisions.

A. BID ITEMS

Refer to the Bid Item Sheet, which shall be included as part of this bidding document.

B. PAYMENT TERMS:

Payments will be made on a bi-weekly basis. Final payment will be within 30 days of the final acceptance of the work and the Contractor and Project Engineer agreeing on final quantities. The Contractor shall provide all certifications of materials to the Project Engineer prior to final payment.

C. Completion Date: The project shall not start no earlier than 10 days after award. Once the Contractor starts the project, the work shall be continuous and shall be completed within 12 consecutive weeks, but no later than November 8, 2025. The Mason County Road Commission reserves the right to add or delete bid quantities. Adjustment in unit prices shall be in accordance with MDOT Specifications Section 103.

Submitted by:	
Address:	
Email:	
Office Phone:	Cell:
Signature:	Date:

Bids shall be e-mailed to <a href="maileo-ma

Closing Date 2:00 P.M., Tuesday, March 26, 2024



NOTICE OF AUTHORIZATION

Permit Number: WRP040382 v. 1 Date Issued: February 15, 2024

Site Name: 53 - Lakeshore Drive over South Bayou of Hamlin Lake

Expiration Date: February 15, 2029

The Michigan Department of Environment, Great Lakes, and Energy (EGLE), Water Resources Division, P.O. Box 30458, Lansing, Michigan 48909-7958, under provisions of the Natural Resources and Environmental Protection Act, 1994 PA 451, as amended: specifically:

□ Part 31, Floodplain Regulatory Authority of the Water Resources Protection.
□ Part 301, Inland Lakes and Streams.
☐ Part 303, Wetlands Protection.
☐ Part 315, Dam Safety.
☐ Part 323, Shorelands Protection and Management.
☐ Part 325, Great Lakes Submerged Lands.
☐ Part 353, Sand Dunes Protection and Management.

Authorized activity:

At Lakeshore Drive over South Bayou of Hamlin Lake, replace the existing crossing with a 33-foot long by 10-foot span by 10-foot rise concrete box culvert. Recess the culvert 1-foot below the stream bottom. Replace the existing sheet pile wall. Place 12.3 cubic yards of fill below the floodplain elevation.

To be conducted at property located in: Mason County, Waterbody: South Bayou of Hamlin Lake Section 27, Town 19N, Range 18W, Hamlin Township

Permittee:

Mason County Road Commission P.O. Box 247 Scottville, Michigan 49454

Issued By:

Benjamin Johnson

Transportation Review Unit Water Resources Division

616-295-2787



MICHIGAN DEPARTMENT OF ENVIRONMENT, GREAT LAKES, AND ENERGY WATER RESOURCES DIVISION PERMIT

	WATERILE	SONOLO DIVIDIONI I ENMIT
Issued To:		
Eric Nelson Mason County R P.O. Box 247 Scottville, Michi	Road Commission gan 49454	
Permit No: Submission No.: Site Name: Issued: Revised: Expires:		ver South Bayou of Hamlin Lake
(EGLE), Water Ro	•	n Department of Environment, Great Lakes, and Energy the provisions of the Natural Resources and Environmental (NREPA); specifically:
☐ Part 303, Wetl☐ Part 315, Dam	n Safety	☐ Part 323, Shorelands Protection and Management ☐ Part 325, Great Lakes Submerged Lands ☐ Part 353, Sand Dunes Protection and Management Floodplain Regulatory Authority)
Zone Manageme Section 401 that the Michigan's water	nt Program and certifies with the discharge from the ac	d under this permit are in compliance with the State Coastal without conditions under the Federal Clean Water Act, ctivities authorized under this permit will comply with eart 31, Water Resources Protection, of the NREPA and blicable.

Permission is hereby granted, based on permittee assurance of adherence to State of Michigan requirements and permit conditions, to:

Authorized Activity:

At Lakeshore Drive over South Bayou of Hamlin Lake, replace the existing crossing with a 33-foot long by 10-foot span by 10-foot rise concrete box culvert. Recess the culvert 1-foot below the stream bottom. Replace the existing sheet pile wall. Place 12.3 cubic yards of fill below the floodplain elevation.

Waterbody Affected: South Bayou of Hamlin Lake

Property Location: Mason County, Hamlin Township, Town/Range/Section 19N/18W/27

Property Tax No.

Authority granted by this permit is subject to the following limitations:

- A. Initiation of any work on the permitted project confirms the permittee's acceptance and agreement to comply with all terms and conditions of this permit.
- B. The permittee, in exercising the authority granted by this permit, shall not cause unlawful pollution as defined by Part 31 of the NREPA.
- C. This permit shall be kept at the site of the work and available for inspection at all times during the duration of the project or until its date of expiration.
- D. All work shall be completed in accordance with the approved plans and specifications submitted with the application and/or plans and specifications attached to this permit.
- E. No attempt shall be made by the permittee to forbid the full and free use by the public of public waters at or adjacent to the structure or work approved.
- F. It is made a requirement of this permit that the permittee give notice to public utilities in accordance with 2013 PA 174 (Act 174) and comply with each of the requirements of Act 174.
- G. This permit does not convey property rights in either real estate or material, nor does it authorize any injury to private property or invasion of public or private rights, nor does it waive the necessity of seeking federal assent, all local permits, or complying with other state statutes.
- H. This permit does not prejudice or limit the right of a riparian owner or other person to institute proceedings in any circuit court of this state when necessary to protect his rights.
- I. Permittee shall notify EGLE within one week after the completion of the activity authorized by this permit.
- J. This permit shall not be assigned or transferred without the written approval of EGLE.
- K. Failure to comply with conditions of this permit may subject the permittee to revocation of permit and criminal and/or civil action as cited by the specific state act, federal act, and/or rule under which this permit is granted.
- L. All dredged or excavated materials shall be disposed of in an upland site (outside of floodplains, unless exempt under Part 31 of the NREPA, and wetlands).
- M. In issuing this permit, EGLE has relied on the information and data that the permittee has provided in connection with the submitted application for permit. If, subsequent to the issuance of a permit, such information and data prove to be false, incomplete, or inaccurate, EGLE may modify, revoke, or suspend the permit, in whole or in part, in accordance with the new information.
- N. The permittee shall indemnify and hold harmless the State of Michigan and its departments, agencies, officials, employees, agents, and representatives for any and all claims or causes of action arising from acts or omissions of the permittee, or employees, agents, or representative of the permittee, undertaken in connection with this permit. The permittee's obligation to indemnify the State of Michigan applies only if the state: (1) provides the permittee or its designated representative written notice of the claim or cause of action within 30 days after it is received by the state, and (2) consents to the permittee's participation in the proceeding on the claim or cause of action. It does not apply to contested case proceedings under the Administrative Procedures Act, 1969 PA 306, as amended, challenging the permit. This permit shall not be construed as an indemnity by the State of Michigan for the benefit of the permittee or any other person.
- O. Noncompliance with these terms and conditions and/or the initiation of other regulated activities not specifically authorized shall be cause for the modification, suspension, or revocation of this permit, in whole or in part. Further, EGLE may initiate criminal and/or civil proceedings as may be deemed necessary to correct project deficiencies, protect natural resource values, and secure compliance with statutes.

- P. If any change or deviation from the permitted activity becomes necessary, the permittee shall request, in writing, a revision of the permitted activity from EGLE. Such revision request shall include complete documentation supporting the modification and revised plans detailing the proposed modification. Proposed modifications must be approved, in writing, by EGLE prior to being implemented.
- Q. This permit may be transferred to another person upon written approval of EGLE. The permittee must submit a written request to EGLE to transfer the permit to the new owner. The new owner must also submit a written request to EGLE to accept transfer. The new owner must agree, in writing, to accept all conditions of the permit. A single letter signed by both parties that includes all the above information may be provided to EGLE. EGLE will review the request and, if approved, will provide written notification to the new owner.
- R. Prior to initiating permitted construction, the permittee is required to provide a copy of the permit to the contractor(s) for review. The property owner, contractor(s), and any agent involved in exercising the permit are held responsible to ensure that the project is constructed in accordance with all drawings and specifications. The contractor is required to provide a copy of the permit to all subcontractors doing work authorized by the permit.
- S. Construction must be undertaken and completed during the dry period of the wetland. If the area does not dry out, construction shall be done on equipment mats to prevent compaction of the soil.
- T. Authority granted by this permit does not waive permit requirements under Part 91, Soil Erosion and Sedimentation Control, of the NREPA, or the need to acquire applicable permits from the County Enforcing Agent (CEA).
- U. Authority granted by this permit does not waive permit requirements under the authority of Part 305, Natural Rivers, of the NREPA. A Natural Rivers Zoning Permit may be required for construction, land alteration, streambank stabilization, or vegetation removal along or near a natural river.
- V. The permittee is cautioned that grade changes resulting in increased runoff onto adjacent property is subject to civil damage litigation.
- W. Unless specifically stated in this permit, construction pads, haul roads, temporary structures, or other structural appurtenances to be placed in a wetland or on bottomland of the water body are not authorized and shall not be constructed unless authorized by a separate permit or permit revision granted in accordance with the applicable law.
- X. For projects with potential impacts to fish spawning or migration, no work shall occur within fish spawning or migration timelines (i.e., windows) unless otherwise approved in writing by the Michigan Department of Natural Resources (MDNR), Fisheries Division.
- Y. Work to be done under authority of this permit is further subject to the following special instructions and specifications:
 - 1. Authority granted by this permit does not waive permit or program requirements under Part 91 of the NREPA or the need to acquire applicable permits from the CEA. To locate the Soil Erosion Program Administrator for your county, visit https://www.michigan.gov/egle/about/organization/water-resources/soil-erosion/sesc-overview and select "Soil Erosion and Sedimentation Control Agencies".
 - 2. The authority to conduct the activity as authorized by this permit is granted solely under the provisions of the governing act as identified above. This permit does not convey, provide, or otherwise imply approval of any other governing act, ordinance, or regulation, nor does it waive the permittee's obligation to acquire any local, county, state, or federal approval or authorization necessary to conduct the activity.

- 3. No fill, excess soil, or other material shall be placed in any wetland, floodplain, or surface water area not specifically authorized by this permit, its plans, and specifications.
- 4. This permit does not authorize or sanction work that has been completed in violation of applicable federal, state, or local statutes.
- 5. The permit placard shall be kept posted at the work site in a prominent location at all times for the duration of the project or until permit expiration.
- 6. This permit is being issued for the maximum time allowed and no extensions of this permit will be granted. Initiation of the construction work authorized by this permit indicates the permittee's acceptance of this condition. The permit, when signed by EGLE, will be for a five-year period beginning on the date of issuance. If the project is not completed by the expiration date, a new permit must be sought.
- 7. Authority granted by this permit does not waive compliance requirements under Part 91, Soil Erosion and Sedimentation Control, of the NREPA. Any discharge of sediment into waters of the state and/or off the road right-of-way is a violation of this permit, Part 91, and Part 31, Water Resources Protection, of the NREPA. A violation of these parts subjects the permittee to potential fines and penalties.
- 8. This permit does not authorize or sanction work that has been completed in violation of applicable federal, state, or local statutes.
- 9. The permittee is responsible for acquiring all necessary easements or rights-of-way before commencing any work authorized by this permit. All construction operations relating to, or part of this project shall be confined to the existing right-of-way limits or other acquired easements.
- 10. Temporary soil erosion and sedimentation control measures shall be installed before or upon commencement of the earth change and shall be maintained daily. Temporary soil erosion and sedimentation control measures shall be maintained until permanent soil erosion and sedimentation control measures are in place and the area is stabilized. Permanent soil erosion and sedimentation control measures for all slopes, channels, ditches, or any disturbed area shall be installed within five (5) calendar days after final grading, or the final earth change has been completed.
- 11. During structure replacement, every precaution shall be taken to prevent debris from entering the watercourse. Any debris reaching the watercourse during the structure removal and shall be immediately retrieved from the water. All material shall be disposed of in an acceptable manner consistent with local, state, and federal regulations.
- 12. The existing structure shall be kept open to pass flow during removal of the existing road fill.

- 13. Prior to the removal of the existing structures, cofferdams of steel sheet piling, gravel bags, clean stone, coarse aggregate, concrete or other acceptable barriers shall be installed to isolate all construction activity from the water. The barriers shall be maintained in good working order throughout the duration of the project. Upon project completion, the accumulated materials shall be removed and disposed of at an upland site.
- 14. All cofferdam and temporary steel sheet pile shall then be removed in its entirety, unless specifically shown to be left in plan on the accepted plans. Cofferdam and sheet pile that is left in place shall be cut off at the elevation shown on the plans and shall be a minimum of one foot below the stream bottom.
- 15. The culvert shall be installed to align with the center line of the existing watercourse at both the inlet and outlet ends and must be buried below the bed to provide a natural channel substrate through the structure as shown on the approved plans.
- 16. All dredge/excavated spoils including organic and inorganic soils, vegetation, and other material removed shall be placed on upland (non-wetland, non-floodplain or non-bottomland), prepared for stabilization, revegetated and reseeded with native Michigan species appropriate to the site, and mulched in such a manner so as to prevent and ensure against erosion of any material into any waterbody, wetland, or floodplain.
- 17. All fill/backfill shall consist of clean inert material that will not cause siltation nor contain soluble chemicals, organic matter, pollutants, or contaminants. All fills shall be contained in such a manner so as not to erode into any surface water, floodplain, or wetland. All raw areas associated with the permitted activity shall be stabilized with sod and/or seed and mulch, riprap, or other technically effective methods as necessary to prevent erosion.
- 18. All other road fill slopes, ditches, and other raw areas draining directly to the watercourse may be protected with riprap, sod and/or seed and mulch as may be necessary to provide effective erosion protection. The placement of riprap shall be limited to the minimum necessary to ensure proper stabilization of the side slopes and fill in the immediate vicinity of the structure
- 19. Road fill side slopes shall not be steeper than 1-on-2 (1 vertical to 2 horizontal) except where headwalls of reinforced concrete, mortar masonry, dry masonry, or other acceptable methods are used.
- 20. All raw areas resulting from the permitted construction activity shall be effectively stabilized with sod and/or seed and mulch (or other technology specified by this permit or project plans) in a sufficient quantity and manner to prevent erosion and any potential siltation to surface waters or wetlands. Temporary stabilization measures shall be installed before or upon commencement of the permitted activity and shall be maintained until permanent measures are in place. Permanent measures shall be in place within five (5) days of achieving final grade.

- 21. All raw earth within 100 feet of a lake, stream, or wetland that is not brought to final stabilization by the end of the active growing season shall be temporarily stabilized with mulch blankets in accordance with the following dates: September 20th for the Upper Peninsula, October 1st for the Lower Peninsula north of US-10, and October 10th for the Lower Peninsula south of US-10.
- 22. If the project, or any portion of the project, is stopped and lies incomplete for any length of time other than that encountered in a normal work week, every precaution shall be taken to protect the incomplete work from erosion, including the placement of temporary gravel bag riprap, temporary seed and mulch, or other acceptable temporary protection.
- 23. Any alterations to the existing road grade elevations other than that shown on the plans will require prior approval from the WRD.
- 24. To avoid disturbance of Northern long-eared bat or Indiana bat, which are federally listed as endangered species, any tree larger than three inches in diameter shall not be cut between April 15th and September 30th of any year.

Issued By:

Benjamin Johnson

Transportation Review Unit Water Resources Division

616-295-2787

THIS PERMIT MUST BE SIGNED BY THE PERMITTEE TO BE VALID.

I hereby assure that I have read, am familiar with, and agree to adhere to the terms and conditions of this permit.

Permittee Signature Date

cc: Hamlin Township Clerk
Mason County Drain Commissioner
Mason County CEA
Nancy Vandervest, Hamlin Township Supervisor
Ryan Worden, Scott Civil Engineering
Scott Heintzelman, MDNR

INDEX OF SHEETS

1. TITLE SHEET

DETOUR

3. GENERAL PLAN OF SITE

4.-5. TYPICAL SECTIONS

6.-7. GENERAL PLAN OF STRUCTURE 8. STEEL SHEETING LAYOUT

9.-10. CROSS SECTION SHEETS

11.-15. GUARDRAIL DETAILS

GENERAL NOTES

MDOT DETAILS NOT INCLUDED IN PLAN SET

R-60-J GUARDRAIL TYPES A, B, BD, T, TD, MGS-8, & MGS-8D

R-80-F GRANULAR BLANKET, UNDERDRAINS, OUTLET ENDINGS FOR UNDERDRAINS, AND SEWER BULKHEADS

r-84-A BOX CULVERT JOINT TIE ASSEMBLIES

DOES NOT EXCEED 1/800 OF THE SPAN LENGTH.

TRIANGULAR MOLDINGS EXCEPT AS OTHERWISE NOTED.

OLD PLANS DO NOT EXIST FOR THIS STRUCTURE.

CONCRETE CAST AGAINST EARTH:

ALL OTHER UNLESS SHOWN ON PLANS:

PRESTRESSED BEAMS:

FOLLOWING GRADES AND STRESSES:

PERMANENT STEEL SHEETING:

COVER FOR REINFORCEMENT ACCORDING TO THE FOLLOWING:

R-96-E SOIL EROSION & SEDIMENTATION CONTROL MEASURES

R-100-I SEEDING AND TREE PLANTING

B-103-E MOLDING, BEVEL, LIGHT STANDARD ANCHOR BOLT ASSEMBLY AND NAME PLATE DETAILS

EXCEPT WHERE OTHERWISE INDICATED ON THESE PLANS, OR IN THE PROPOSAL AND

THE PROPOSED IMPROVEMENTS COVERED BY THESE PLANS ARE IN ACCORDANCE WITH THE AASHTO: A POLICY ON GEOMETRIC DESIGN OF HIGHWAYS AND STREETS, 2011.

BEVEL ALL EXPOSED CONCRETE CORNERS SHOWN SQUARE ON THE PLANS WITH $\frac{1}{2}$ "

UNLESS OTHERWISE SHOWN ON THE PLANS, PROVIDE MINIMUM CONCRETE CLEAR

THE DESIGN OF THE STRUCTURAL MEMBERS IS BASED ON MATERIAL OF THE

3 in.

1 in.

2 in.

fy = 50,000 psi

TRANSPORTATION STANDARD SPECIFICATIONS FOR CONSTRUCTION, 2020 EDITION.

THE DESIGN OF THIS STRUCTURE IS BASED ON CURRENT AASHTO LRFD BRIDGE DESIGN, HL—93 LOADING. LIVE LOAD PLUS DYNAMIC LOAD ALLOWANCE DEFLECTION

SUPPLEMENTAL SPECIFICATIONS CONTAINED HEREIN, ALL MATERIALS AND WORKMANSHIP SHALL BE ACCORDING TO THE MICHIGAN DEPARTMENT OF

HAMLIN TOWNSHIP

IN CO-OPERATION WITH

HAMLIN TOWNSHIP

PLAN AND PROFILE OF PROPOSED

BRIDGE REPLACEMENT

LAKESHORE DR. OVER SOUTH BAYOU

SECTION 27, HAMLIN TOWNSHIP, T19N, R18W

FOR THE PROTECTION OF UNDERGROUND UTILITIES AND IN CONFORMANCE WITH PUBLIC ACT 174 OF 2013, THE CONTRACTOR SHALL CONTACT MISS DIG SYSTEM, INC. BY PHONE AT 811 OR 800-482-7171 OR VIA THE WEB AT EITHER ELOCATE.MISSDIG.ORG FOR SINGLE ADDRESS OR RTE.MISSDIG.ORG, A MINIMUM OF 3 BUSINESS DAYS PRIOR TO EXCAVATING, EXCLUDING WEEKENDS AND HOLIDAYS. ALL "MISS DIG" PARTICIPATING MEMBERS WILL THUS BE ROUTINELY NOTIFIED. THIS DOES NOT RELIEVE THE CONTRACTOR OF THE RESPONSIBILITY OF NOTIFYING UTILITY OWNERS WHO MAY NOT BE A PART OF THE "MISS DIG" ALERT SYSTEM.



PROJECT LOCATION

UTILITIES

ELECTRIC — CONSUMERS ENERGY ERIC MARR 300 CHESTNUT ST CADILLAC, MI 49601 231-779-5536 eric.marr@cmsenergy.com

GAS - DTE LARRY BOURKE 3609 BJORNSON RD. BIG RAPIDS, MI 49307 231-349-2364 lawrence.bourke@dteenergy.com

CTV - CHARTER
BRAD KULICAMP
315 DAVIS STREET
GRAND HAVEN, MI 49417
616-607-2356
BRAD.KULICAMP@CHARTER.COM

DESIGN CRITERIA

DESIGN SPEED	20 MPH
POSTED SPEED	25 MPH
PRESENT ADT (2023)	250
PRESENT COM.	1%
DESIGN ADT (2043)	305
DESIGN COM.	1%
DESIGN LOADING	HL-93
DEFLECTION	L/800

CONTRACT FOR: CULVERT REPLACEMENT AND RELATED APPROACH WORK

HAMLIN TOWNSHIP

NANCY VANDERVEST - TWP SUPERVISOR

DATE

SCOTT CIVIL ENGINEERING COMPANY
1345 MONROE AVENUE. SUITE 136

PREPARED UNDER THE SUPERVISION OF:

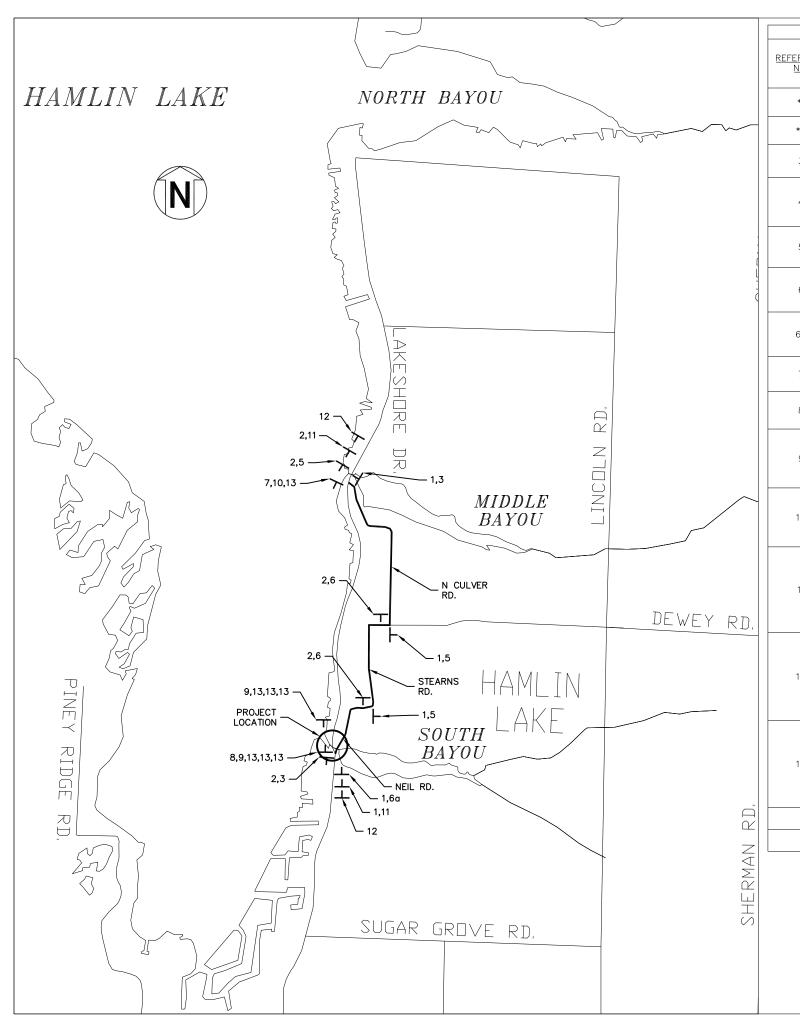
POB: 9+60 POE: 12+00 PROJECT LENGTH = 240' FOUNTAIN RD. HAMLIN LAKE NORTH BAYOU HAMLIN TWF 24 MIDDLE DEWEY RD. HAMLIN SOUTH LAKE BAYOU RIDGE z SUGAR GROVE RD.

ESHORE DR. OVER SOUTH BAYOU

RYAN T. WORDEN, P.E. REGISTERED PROFESSIONAL ENGINEER NO. 53319 DATE

EGI E WR 2M0382 v1.0 proved ssued On:02/15/20

Issued Ön:02/15/2024 Expires On:02/15/2029



		CIONI DETAILS		
	;	SIGN DETAILS		
REFERENCE NO.	<u>SIGN</u>	<u>SIGN</u> TYPE/SIZE	QUANTITY	PAY QUANTITY (Sft)
*1	LAKESHORE DR. NORTH	D3-2a 3' x 2'	5	30.0
*2	LAKESHORE DR. SOUTH	D3-2a 3' × 2'	6	36.0
3	DETOUR ENDS	M4-8a 2' × 1.5'	2	6.0
4	DETOUR Î	M4-9 2.5' x 2'	0	0.0
5	DETOUR ←	M4-9(L) 2.5' × 2'	4	20.0
6	DETOUR	M4-9(R) 2.5' x 2'	2	10.0
6a	DETOUR	M4-9(UR) 2.5' x 2'	1	5.0
7	DETOUR	M4-10(L) 4' x 1.5'	1	6.0
8	DETOUR	M4-10(R) 4' x 1.5'	1	6.0
9	ROAD CLOSED	R11-2 4' x 2.5'	2	20.0
10	ROAD CLOSED TO THRU TRAFFIC	R11-4 5' x 2.5'	1	12.5
11	DETOUR AHEAD	W20-2 4' × 4'	2	32
12	ROAD CLOSED AHEAD	W20-3 4' × 4'	2	32
13		TYPE III BARRICADE	7	_
		N, TYPE B, TEM FURN AND	OPER TOTAL	149.5
	*SIGN, TYP	E B, TEMP, PRI FURN AND	SMATIC, SPEC, OPER TOTAL	66.0

NOTES:

- 1. CONTRACTOR TO FURNISH AND PLACE ALL SIGNS FOR DETOUR ROUTE AS INDICATED ON THIS SHEET OR AS DIRECTED BY THE ENGINEER.
- 2. CONTRACTOR TO FURNISH AND PLACE TYPE III BARRICADES, HIGH INTENSITY, LIGHTED, AS SHOWN ON THIS SHEET OR AS DIRECTED BY THE ENGINEER.
- 3. ADDITIONAL TYPE III BARRICADES AND TYPE B TEMPORARY SIGNING MAY BE REQUIRED TO SUFFICIENTLY CONTROL AND DIRECT TRAFFIC, AS DIRECTED BY THE
- 4. THE SPECIAL FABRICATION SIGNING WILL BE BLACK LETTERING ON AN ORANGE BACKGROUND.
- 5. ALL SIGNS SHALL HAVE BORDERS AS REQUIRED IN THE 2011 MICHIGAN MANUAL ON UNIFORM TRAFFIC CONTROL DEVICES (MMUTCD).
- 6. ALL SIGN POSTS MUST BE DRIVEN INTO THE GROUND AS SPECIFIED IN THE

TRAFFIC CONTROL QUANTITIES					
PAY ITEM NO. ITEM OF WORK UNIT					
8120012	Barricade, Type III, High Intensity, Double Sided, Lighted, Furn	Ea	7		
8120013	Barricade, Type III, High Intensity, Double Sided, Lighted, Oper	Ea	7		
8120170	Minor Traf Devices	LSUM	1		
8120350	Sign, Type B, Temp, Prismatic, Furn	Sft	150		
8120351	Sign, Type B, Temp, Prismatic, Oper	Sft	150		
8120352	Sign, Type B, Temp, Prismatic, Spec, Furn	Sft	66		
8120353	Sign, Type B, Temp, Prismatic, Spec, Oper	Sft	66		

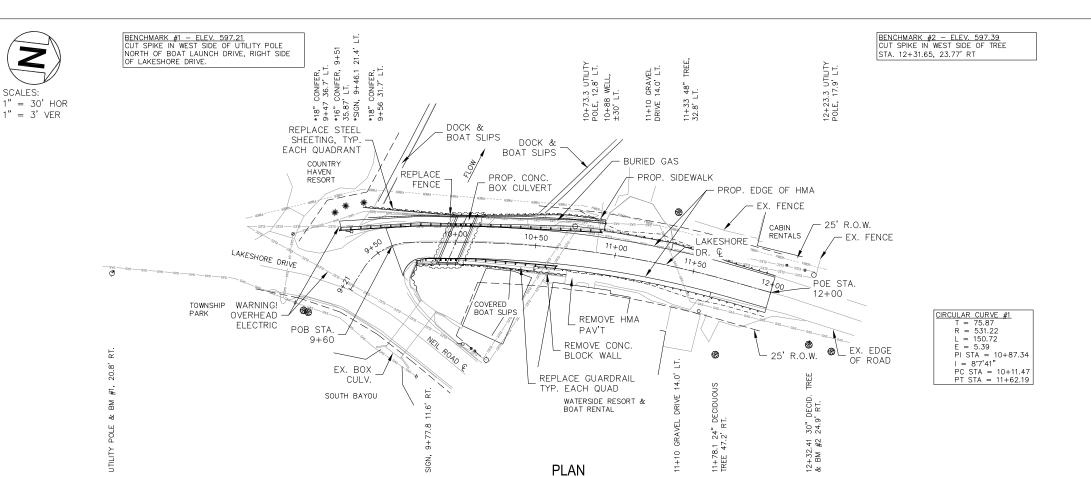
HAMLIN TOWNSHIP

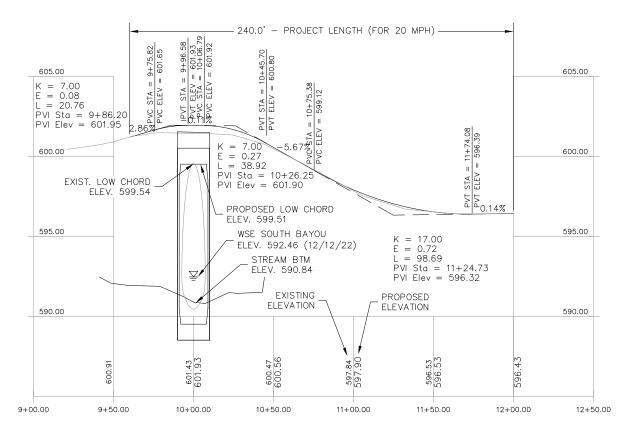
DETOUR LAKESHORE DR. **OVER SOUTH BAYOU**

SCECO

GRAND RAPIDS, MICHIGAN P0403 75

DRAWN AE CHECKED RTW DATE 10/23/23 ed Issued On 000





PROFILE

SCALES:

GUARDRAIL LAYOUT						
LEFT			RIGHT			
STATION COMMENT		STATION	COMMENT			
9+40.2	TYPE B APPROACH TERMINAL (50')	**9+76.5	START TYPE B, 3'-1.5" POST SPA.			
*9+79.6	START TYPE B, 3'-1.5" POST SPA.	9+89.0	START CULV. POSTS 3'-1.5" SPA.			
9+98.4	START CULV. POSTS 3'-1.5" SPA.	10+01.5	END CULV. POSTS 3'-1.5" SPA.			
10+10.9	END CULV. POSTS 3'-1.5" SPA.	10+04.6	START CULV. POSTS 3'-1.5" SPA.			
10+14.0	START CULV. POSTS 3'-1.5" SPA.	10+14.0	TYPE B APPROACH TERMINAL (50')			
10+29.6	START CULV. POSTS 6'-3" SPA.					
10+42.1	TYPE B APPROACH TERMINAL (50')					

*STATIONING AT CURVED CENTERLINE ALIGNMENT **APPROXIMATE END OF EX. THRIE BEAM TRANSITION

GENERAL NOTES

THE WORK COVERED BY THESE PLANS INCLUDES: MAINTAINING TRAFFIC, REMOVAL OF THE EXISTING CULVERT, CONSTRUCTION OF THE PROPOSED BOX CULVERT, STEEL SHEETING REPLACEMENT, SIDEWALK, AND APPROACH ROAD WORK TO THE

THE CONTRACTOR SHALL LOCATE ALL ACTIVE UNDERGROUND UTILITIES PRIOR TO STARTING WORK AND SHALL CONDUCT HIS OPERATIONS IN SUCH A MANNER AS TO ENSURE THAT THOSE UTILITIES NOT REQUIRING RELOCATION WILL NOT BE DISTURBED

VEHICLE TRAFFIC IS TO BE DETOURED OVER OTHER EXISTING ROADS.

MEASURES SHALL BE TAKEN WHEN REMOVING THE EXISTING CULVERT TO ENSURE THAT PORTIONS DO NOT FALL INTO THE WATER. MATERIAL FALLING INTO THE WATER SHALL BE REMOVED WITHIN 24 HOURS. SINCE DISTURBANCE OF THE WATERWAY BOTTOM MAY BE AS HARMFUL AS THE DEBRIS ITSELF, THE PREVENTATIVE MEASURES MUST BE EFFECTIVE.

THE WATER LEVEL OF THE BAYOU IS SUBJECT TO CHANGE BASED ON THE SEASON. THE CONTRACTOR IS RESPONSIBLE FOR MAKING A DETERMINATION OF WATER LEVELS THAT MAY EXIST DURING CONSTRUCTION.

IMMEDIATELY AFTER THE CONSTRUCTION OF THE CULVERT IS COMPLETED, TOPSOIL, SEEDING, FERTILIZER, STRAW MULCH BLANKETS AND SLOPE PROTECTION SHALL BE PLACED ON THE ADJACENT EMBANKMENT SLOPES.

DATUM REFERS TO USGS DATUM.

TEMPORARILY STORED EXCAVATED MATERIAL SHALL NOT BE ALLOWED TO ERODE INTO THE WATERCOURSE.

REMOVAL NOTES:

TOPO ITEMS SHOWN WITH AN ASTERISK (*) SHALL BE REMOVED. PAYMENT FOR REMOVAL SHALL BE INCLUDED IN THE RESPECTIVE REMOVAL ITEMS. ALL OTHERS SHALL REMAIN IN PLACE

SALVAGE AND REPLACE STOP SIGN AND ROAD NAME PLACARDS, INCLUDE PAYMENT IN OTHER ITEMS.

SAW CUTTING AND REMOVAL OF ANY CONCRETE OR HMA PAVEMENT BEHIND THE GUARDRAILS SHALL BE PAID AS "PAVT,

REMOVAL OF MASONRY WALL IN THE NE QUADRANT SHALL BE INCLUDED IN ITEM "STRUCTURE, REM".

UTILITY NOTES:

DTE HAS A GAS MAIN ALONG THE WEST STEEL SHEETING, TO BE ABANDONED BY OTHERS.

CONSUMERS ENERGY HAS OVERHEAD ELECTRIC ALONG THE WEST SIDE OF THE ROAD. THE ARE TO BE RELOCATED BY OTHERS TO A NEIL ROAD POLE AND ROUTED BACK TO LAKESHORE DRIVE POLE AT STATION 10+73.

CHARTER COMMUNICATION HAS AN AFRIAL LINE ALONG THE WEST SIDE THAT WILL FOLLOW THE ELECTRIC RELOCATION PATH. THERE IS A BURIED FIBER OPTIC OUTSIDE OF THE WEST SHEETING TO BE ABANDONED BY OTHERS.

EXISTING STRUCTURE NOTES

MULTIPLATE CMP PIPE ARCH (14-10" SPAN BY 9'-1" RISE) WITH STEEL SHEET HEAD WALLS. POSTED LOAD LIMIT IS

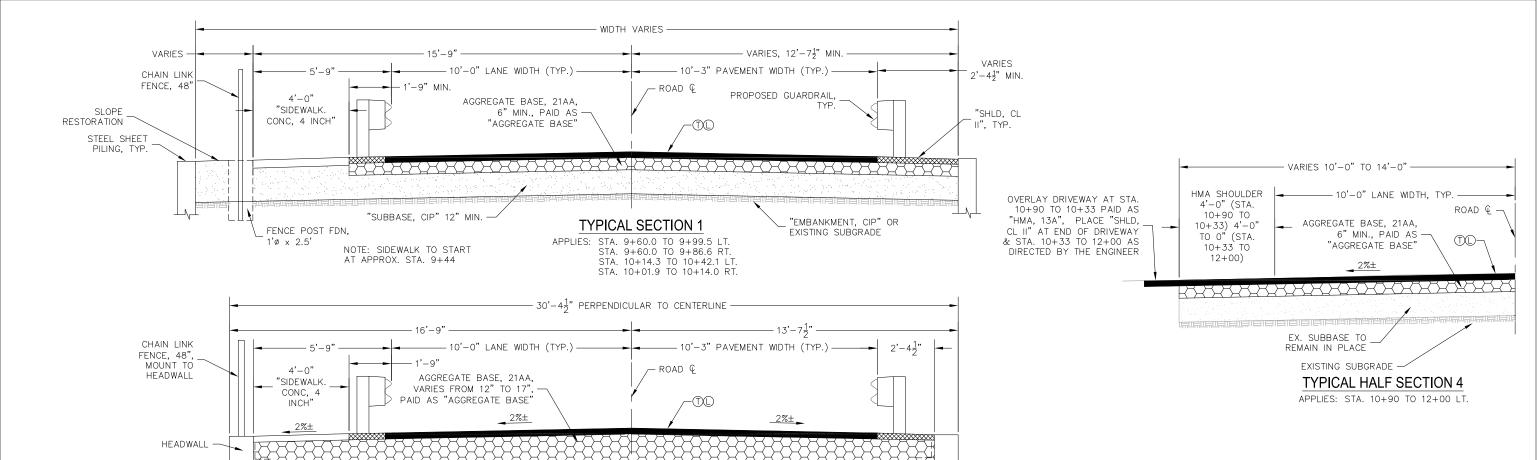
HAMLIN TOWNSHIP

GENERAL PLAN OF SITE LAKESHORE DRIVE **OVER SOUTH BAYOU**

SCECO

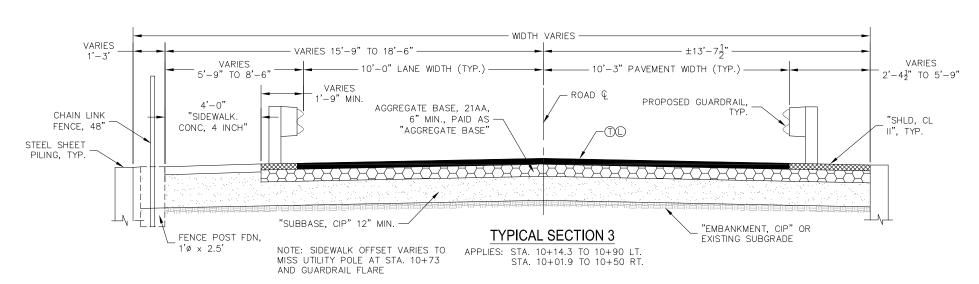
SCOTT CIVIL ENGINEERING COMPANY GRAND RAPIDS, MICHIGAN

AE CHECKED RTW DATE 9/14/23 DRAWN



TYPICAL SECTION 2

APPLIES: STA. 9+99.5 TO 10+14.3 LT. STA. 9+86.6 TO 10+01.9 RT.



TOP OF CULVERT

NOTES:

PAY QUANTITIES FOR THE ITEMS "EXCAVATION, EARTH", "EMBANKMENT, CIP", AND "SUBBASE, CIP" SHALL BE BASED ON PLAN QUANTITY EXCEPT IN THE CASE OF A DESIGN CHANGE OR DEMONSTRATED ERROR.

PRIOR TO PLACEMENT OF SUBBASE AND EMBANKMENT, TOPSOIL, VEGETATION, AND GRAVEL SHALL BE STRIPPED IN ACCORDANCE WITH THE 2020 MDOT STANDARD SPECIFICATIONS SECTION 205.03. TOPSOIL AND GRAVEL STRIPPING WILL NOT BE PAID FOR SEPARATELY, BUT IS INCLUDED IN THE ITEM "EXCAVATION, EARTH". THE ENGINEER ESTIMATED THE STRIPPING QUANTITY USING A DEPTH OF 6".

AGGREGATE BASE IS TO BE 21AA IN ACCORDANCE WITH SECTION 902 OF THE STANDARD SPECIFICATIONS FOR CONSTRUCTION.

SAW CUTTING OF EXISTING PAVEMENT AT LIMITS OF PROJECT IS INCLUDED IN THE PAY ITEM "HMA, 13A".

ALL HMA PAVEMENT IS PAID AS "HMA, 13A", REGARDLESS OF LOCATION PLACED.

SEED MIXTURE SHALL BE THM.

HMA APPLICATION TABLE						
IDENTIFICATION REMARKS		PAY ITEM DESCRIPTION	RATE OF APPLICATION	PERFORMANCE GRADE		
TOP COURSE		НМА, 13А	165 LB/SYD	58 - 28		
LEVEL COURSE		HMA, 13A	165 LB/SYD	58 - 28		
		HMA BOND COAT	0.05 - 0.15 GAL/SYD			

*WILL BE PAID FOR AS PART OF THE PAY ITEM HMA MIXTURE — NOT A PAY ITEM NOTE: THE AGGREGATE WEAR INDEX SHALL BE A MINIMUM 220 FOR THE TOP COURSE

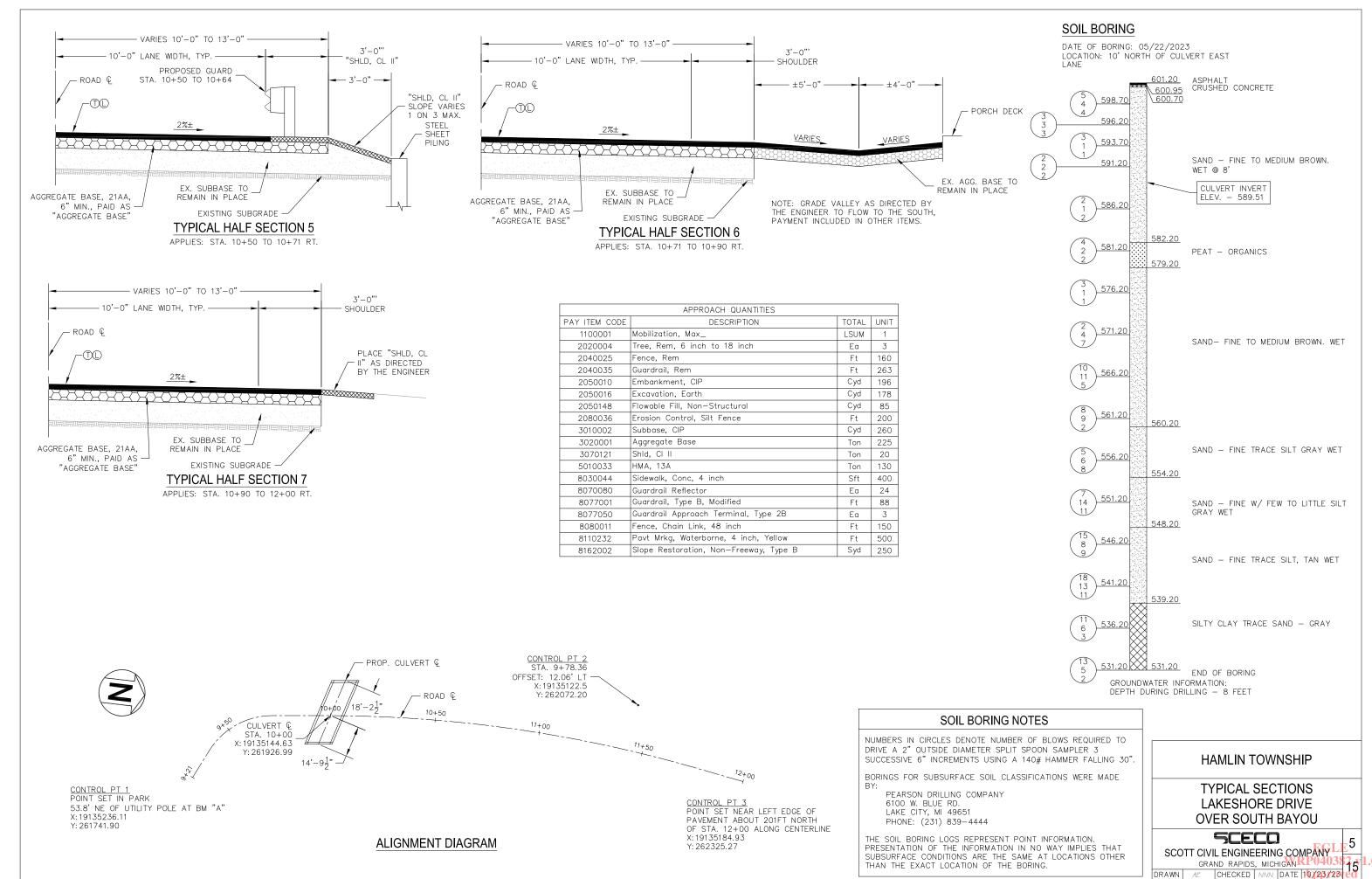
HAMLIN TOWNSHIP

TYPICAL SECTIONS
LAKESHORE DRIVE
OVER SOUTH BAYOU

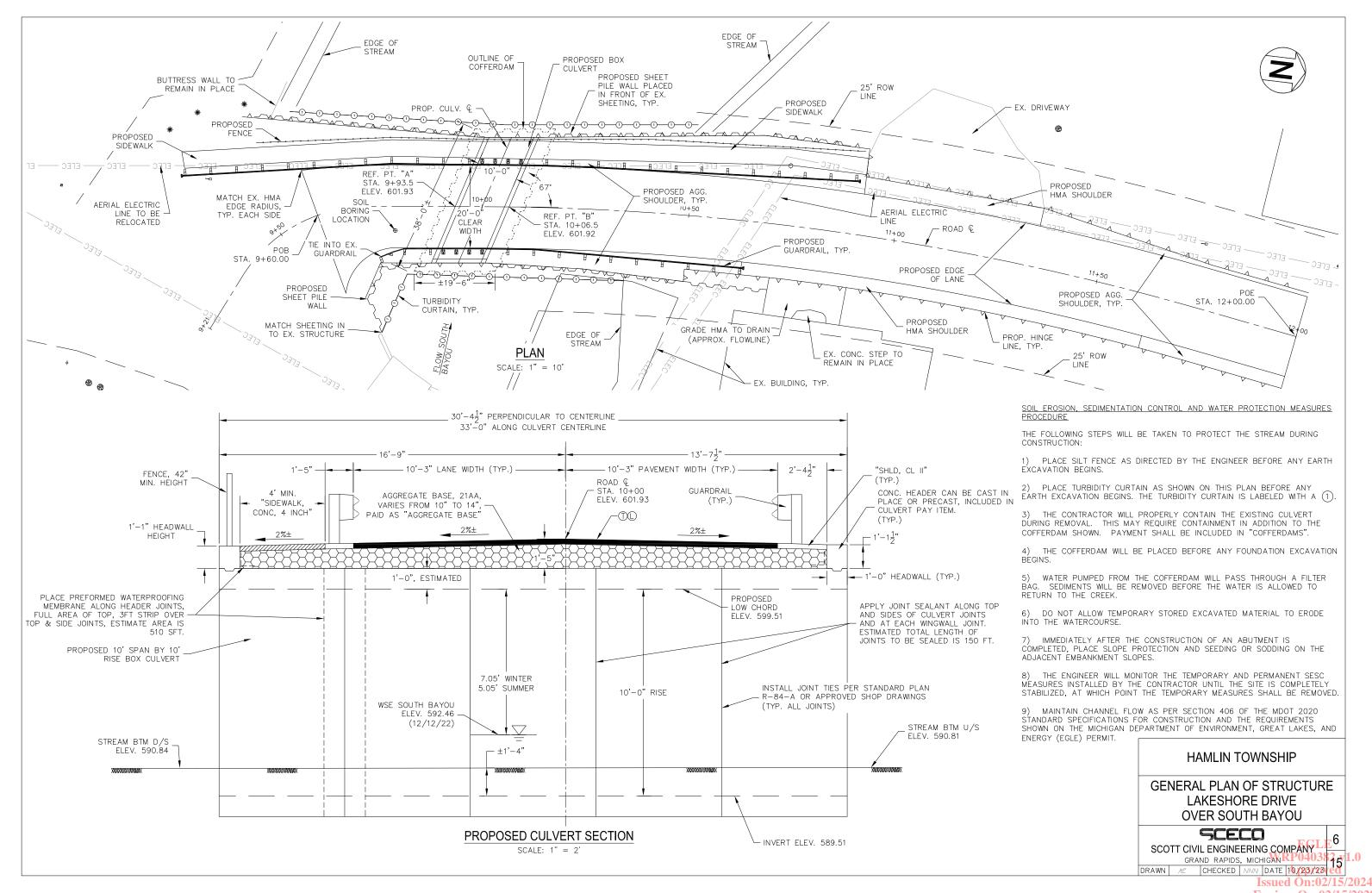
SCECO

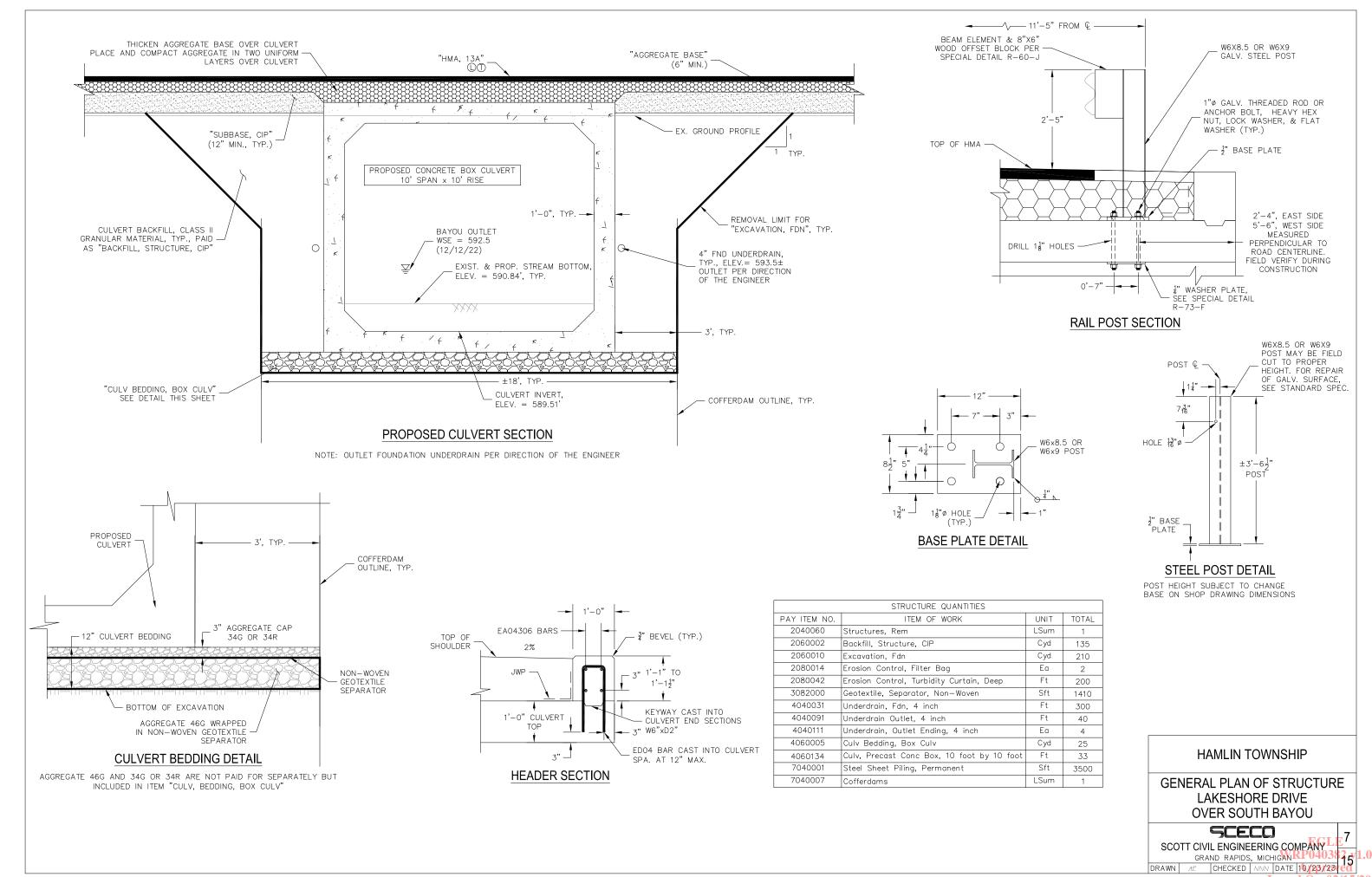
SCOTT CIVIL ENGINEERING COMPANY GRAND RAPIDS, MICHIGAN PO403

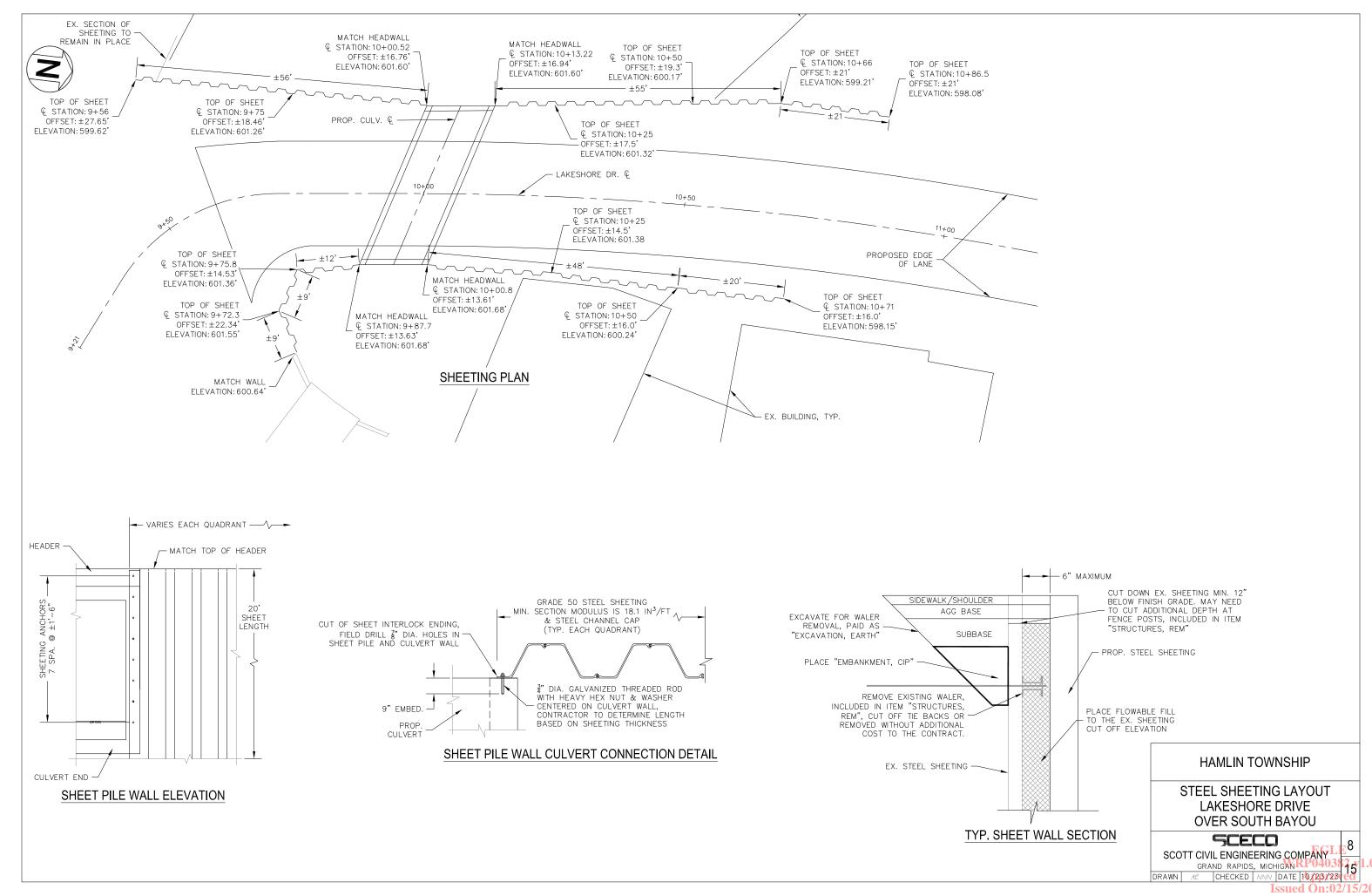
DRAWN AE CHECKED NNN DATE 10/23/23 ed

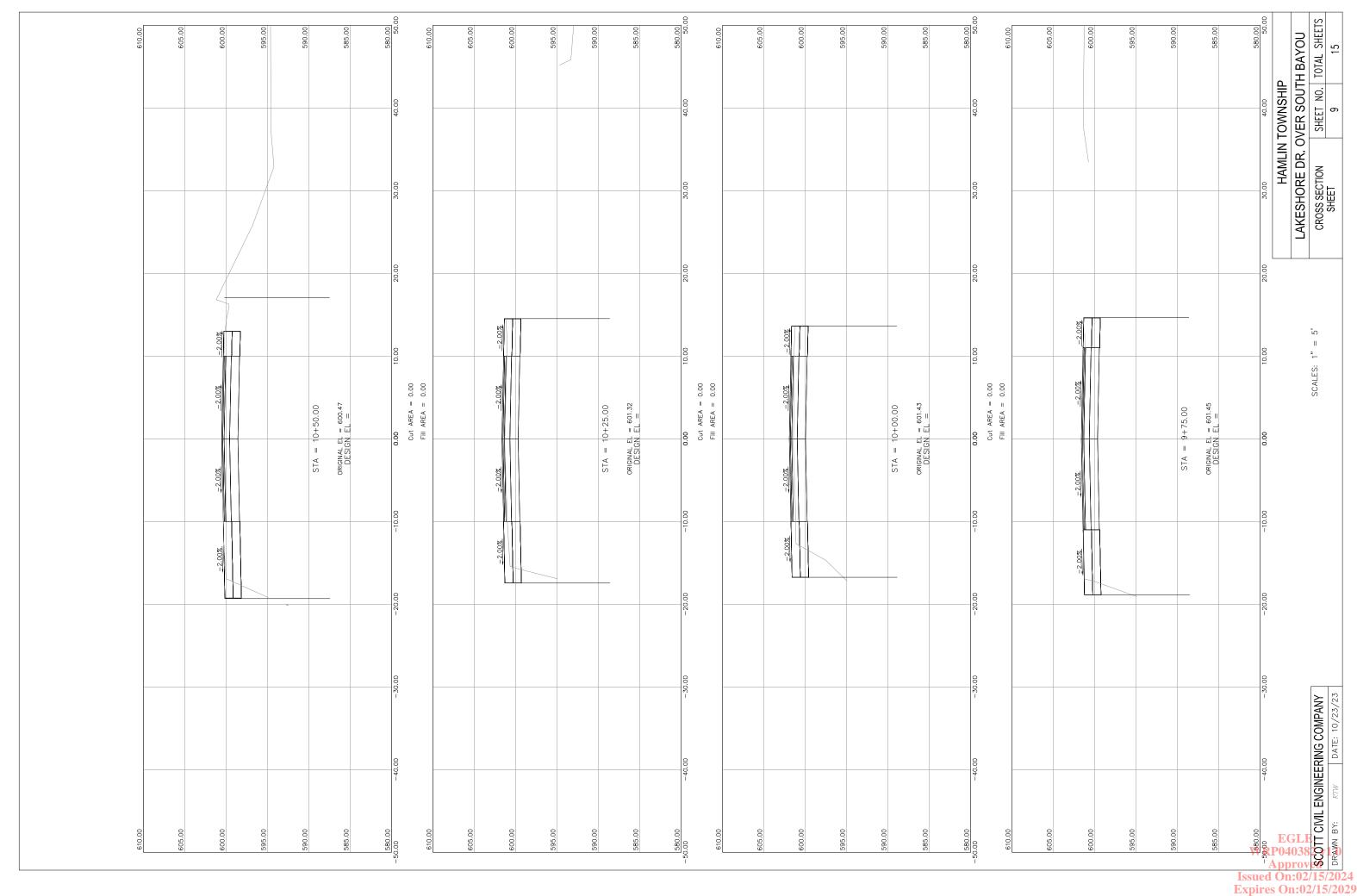


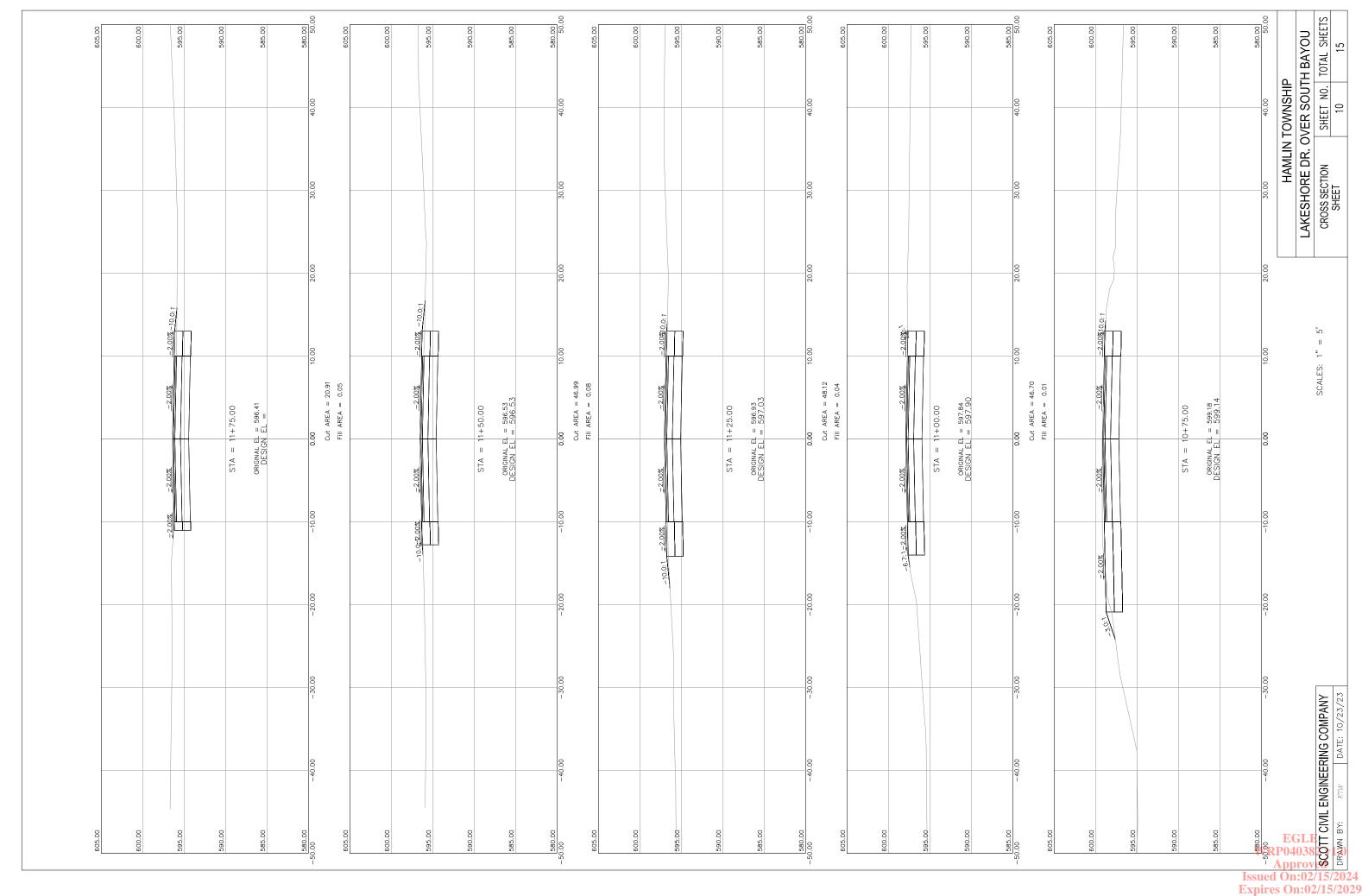
Issued On:02/15/2024 Expires On:02/15/2029

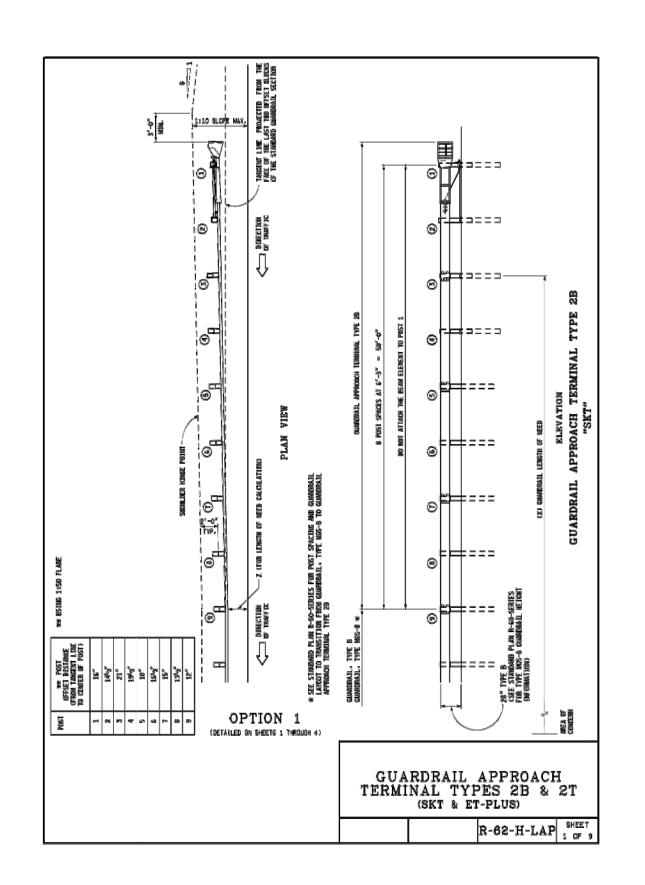


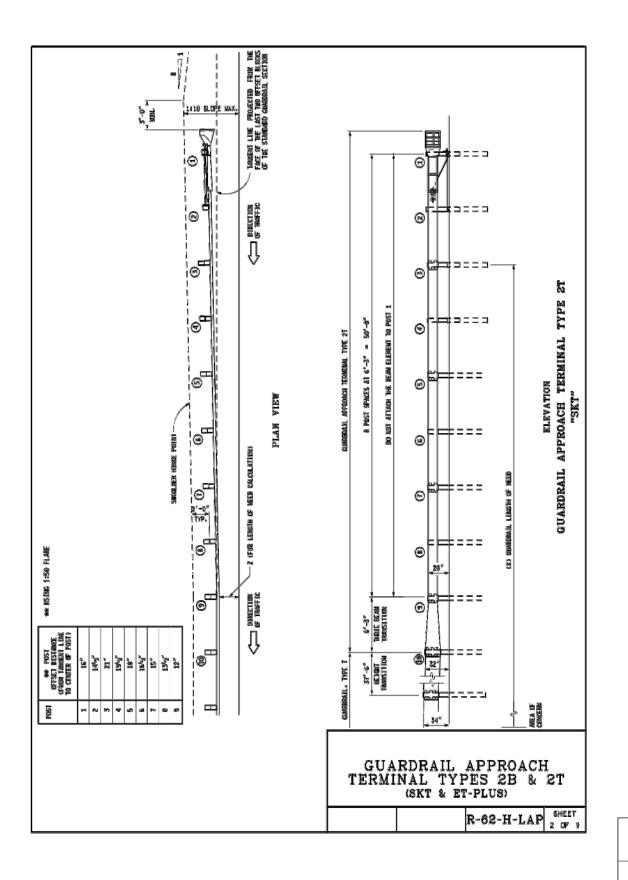










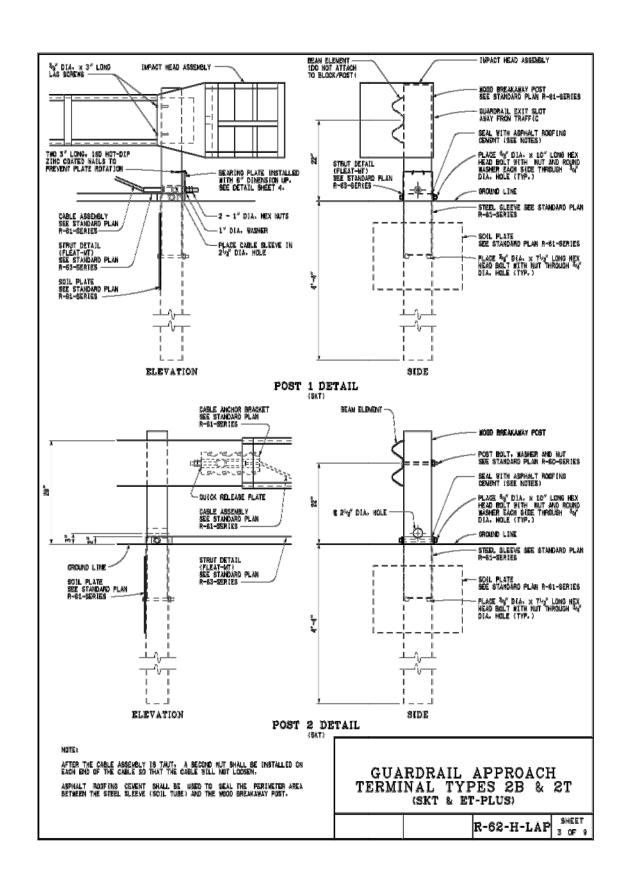


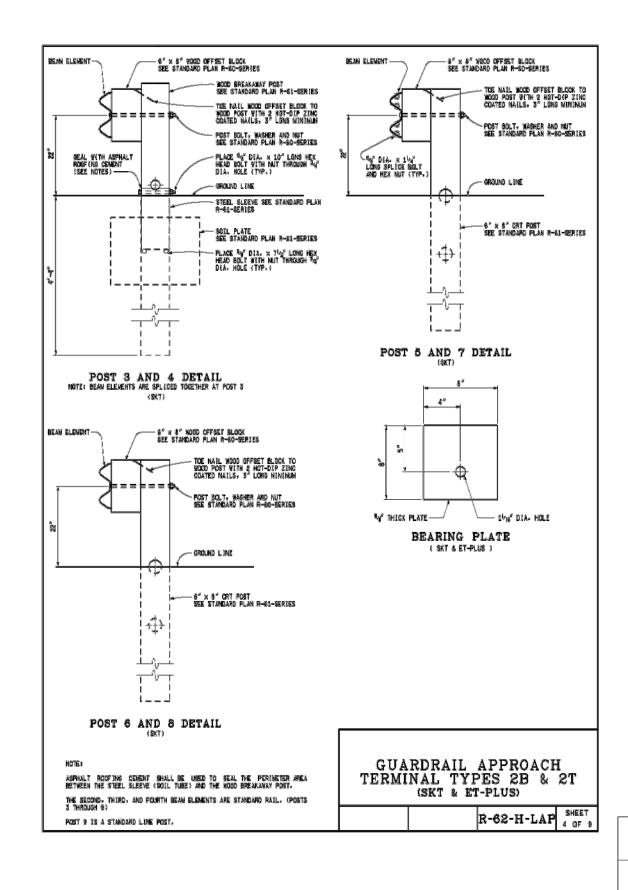
GUARDRAIL DETAILS LAKESHORE DRIVE OVER SOUTH BAYOU

SCECO

SCOTT CIVIL ENGINEERING COMPANY LET GRAND RAPIDS, MICHIGAN ROUND STATE OF THE SCOTT COMPANY LET STATE OF THE SCOTT COMPANY L

DRAWN AE CHECKED NNN DATE 10/19/23 15



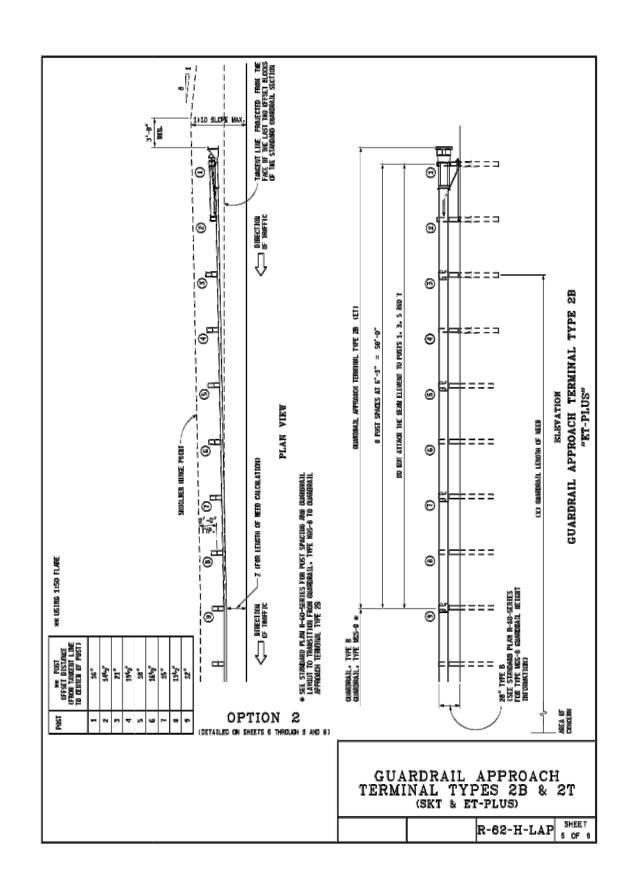


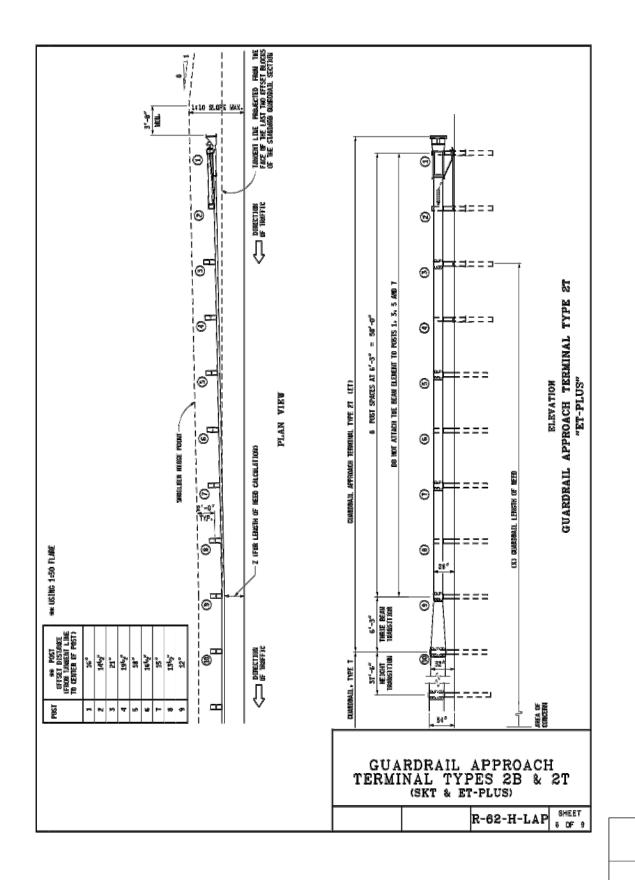
GUARDRAIL DETAILS LAKESHORE DRIVE OVER SOUTH BAYOU

SCECO

SCOTT CIVIL ENGINEERING COMPANY CRAND RAPIDS, MICHIGAN PO403575

Expires On:02/15/2029

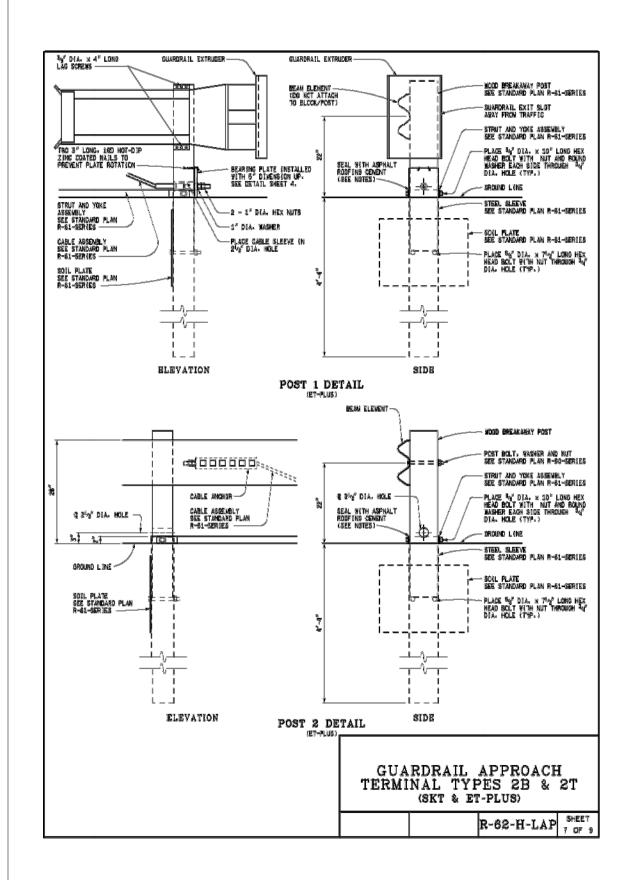


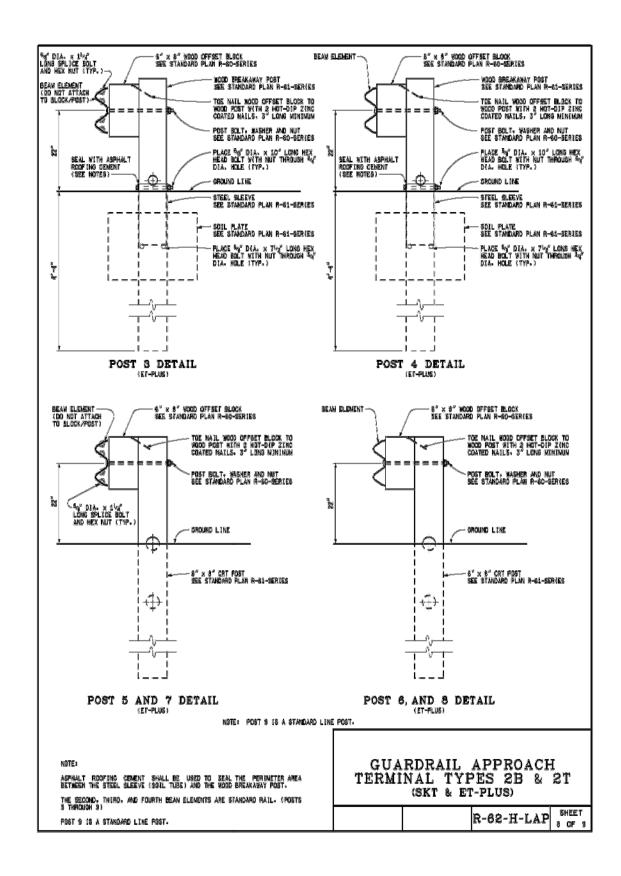


GUARDRAIL DETAILS LAKESHORE DRIVE OVER SOUTH BAYOU

SCECO

SCOTT CIVIL ENGINEERING COMPANY LE13
GRAND RAPIDS, MICHIGAN RP 04038 15





GUARDRAIL DETAILS LAKESHORE DRIVE OVER SOUTH BAYOU

SCECO

SCOTT CIVIL ENGINEERING COMPANY
GRAND RAPIDS, MICHIGAN RP040382

DRAWN AE CHECKED NAN DATE 10/19/23 ed Issued On:02/15/2024

ALL 1010 SLOPES SHALL BE GRACED TO CLASS A SLOPE TOLERANCES. PHEN SITE CONDITIONS WARRANT AND WITH THE APPROVAL OF THE ENGINEER, GUARDRAIL APPROVAL APPROV CHARDRAIL REFLECTORS AND OTHER ATTACHMENTS MAKE NOT TO BE USED ON THE CHARDRAIL APPROACH TERMINAL. PLACE REFLECTORS BECINNING ON STANDARD RUN DY GUARDRAIL. LIBE REPLECTIVE SHEETING ACCORDING TO THE FOLLOWING TRAFFIC COMDITIONS:
(MOTE: ALTERNATE 3" BLACK AND 3" YELLOW STRIPES ON A 48" ANOLE) TRAFFIC PASSING ON TRAFFIC PASSING ON TRAFFIC PASSING ON THE LEFT SIDE BOTH SICES THE RIGHT SIDE THE PORTION OF THE IMPACT HEAD ASSEMBLY FACING TRAFFIC SHALL BE COMPLETELY COVERED WITH MICH INTENSITY ACHESIVE REFLECTIVE SHEETING. GUARDRAIL APPROACH TERMINAL TYPES 2B & 2T (SKT & ET-PLUS) R-62-H-LAP SHEET

HAMLIN TOWNSHIP

GUARDRAIL DETAILS LAKESHORE DRIVE **OVER SOUTH BAYOU**

SCECO

SCECO
SCOTT CIVIL ENGINEERING COMPANY LE 15
GRAND RAPIDS, MICHIGAN P0403 15
DRAWN AE CHECKED NAN DATE 10/19/23 10
ISSUED On:02/15/2024